


Picture 1 No Infrastructure



Picture 3 Flood Prone Area



Picture 2 No Infrastructure



Picture 4 Not ADA compliant – Lack of Signage



Picture 5 Trail Adjacent to Roadway




Picture 7 Abandoned rail - user hazard




Picture 6 No Existing Ped Crossing



Picture 8 Trail adjacent to Roadway at Grade



Picture 9 Flood Prone Area



Picture 11 Lack of Buffer between Traffic



Picture 10 Trail Adjacent to Roadway at Grade



Picture 12 No Lighting Lack of Amenities



Picture 13 No Shade




Picture 15 Flood Prone Area, No traffic barrier, No Shade



Picture 14 No Shade



Picture 16 Future Connection



Picture 17 No Trash Receptacles



Picture 19 Lack of amenities



Picture 18 Lack of Access to Adjacent Apartments



Picture 20 Not ADA compliant, Lack of Safety Signage




Picture 21 Not ADA compliant Lack of Signage




Picture 23 Not ADA Compliant Exposed Crossing



Picture 22 Lack of Separation from Rail



Picture 24 Safety Concern - Cyclists in Roadway



Picture 25 Safety Concern - Cyclists in Roadway